

Hobart Beach, Bournda Lagoon and Beach loop



Hard track 139m

This is an expansive walk out from Hobart Beach camping area taking in some of the best sights of Bournda National Park. The walk explores the area from the campsite, and around Bournda Lagoon, before following the beautiful North Tura and Bournda beaches back to the start. There is plenty of opportunity along this walk to get the toes wet and to simply enjoy your surroundings.

38m

Hobart Beach campground

This is a well-established campsite close to the beach and lake. There are garbage and recycling bins. Each camping space is well-defined and there is a large covered common area. The camp surrounds the stone and timber toilet and laundry facility.

Bondi Lake

Bondi Lake lies south of Tathra, behind Bournda Beach in Bournda National Park. The lake, when filled, is a shallow body of fresh water, which is fed by streams all found within the National Park. The lake, when dry, resembles a paddock with many kangaroos grazing in the middle of the dry lake. The lake can be accessed by bush tracks from Bournda Lagoon car park or Hobart Beach camping area.

Bournda Beach picnic area

Bournda Beach picnic area is found next to Bournda Lagoon car park, in Bournda National Park. The picnic area is shaded by the trees behind Bournda Beach, which is between Tathra and Merimbula. The picnic area has modest facilities with a few picnic tables, BBQ pit and a toilet nearby. The picnic area is a great place to eat lunch before heading down to Bournda Beach or Lagoon, which are only a stroll away through the bush.

Bournda Lagoon Lookout

Bournda Lagoon lookout is a small unfenced rock platform perched above Bournda Lagoon, in Bournda National Park. The views to the south, over the lake, reveal how close the lagoon is to the beach. The angle of the lookout onto the water gives a look through the water to the bottom of the lagoon.

North Tura Lookout

North Tura Beach Lookout is located between Tathra and Merimbula in Bournda National Park. The lookout has stunning views over North Tura Beach, all the way south to Tura Headland and out to sea. The lookout is also a great viewing point for Turingal Head and Bournda Island. The lookout is easily accessed from North Tura car park and is wheelchair-accessible.

Before You walk

Bushwalking is fun and a wonderful way to enjoy our natural places. Sometimes things go bad, with a bit of planning you can increase your chance of having an ejoyable and safer walk. Before setting off on your walk check

- 1) Weather Forecast (BOM South Coast District)
- 2) Fire Dangers (Far South Coast, unknown)
- 3) Park Alerts (Bournda National Park)
- 4) Research the walk to check your party has the skills, fitness and equipment required
- 5) Agree to stay as a group and not leave anyone to walk solo

Think before you TREK

The 'Think before you TREK' program developed by NSW Police & NPWS promotes the benefits of planning ahead for your bushwalking trip by using an easy to remember acronym:

Take adequate supplies of food, water, navigation and first aid equipment.

Register your planned route and tell friends and family when you expect to return.

Emergency beacon (PLB's) should be carried on walks with significant gaps in mobile coverage (check terrain profile).

Keep to your planned route and follow the map and walking trails.

Topo Maps

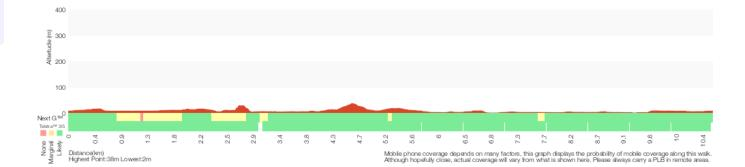
The maps provided on wildwalks are helpful, but there are times where you may need maps covering a broader area. Maps that cover this walk include:

1:25 000 Map Series:88242N WOLUMLA **1:100 000 Map Series**:8824 BEGA

Grade

This walk has been graded using the AS 2156.1-2001. The overall grade of the walk is dertermined by the highest classification along the whole track.

4	Grade 4/6 Hard track		
Length	10.6 km Circuit		
Time	3 hrs 45 mins		
Quality of track	Rough track, where fallen trees and other obstacles are likely (4/6)		
Signs	Directional signs along the way (3/6)		
Experience Required	No experience required (1/6)		
Weather	Storms may impact on navigation and safety (3/6)		
Infrastructure	Limited facilities (such as cliffs not fenced, significant creeks not bridged) (4/6)		



Are you ready to have fun?

Please ensure you and your group are well prepared and equipped for all possible hazards and delays. Check park closures, weather information and Fire Danger Rating before setting out. Optional side trips and alternate routes noted are not included in this walks overall grade, length or time estimate. Please allow extra time for resting and exploring areas of interest. The authors, staff and owners of wildwalks take care in preparing this information but will not accept responsibility for any inconvenience, loss or injury you may experience. Please take care, have fun - Happy Walking.

Getting there Traveling by car is the only practical way to get to Hobart Beach large shelter (gps: -36.797, 149.94). Car: A park entry fee is required for driving into the park.

This is a circuit, so you will finish back at the start.

Find up to date and more information inlcuding; travel directions, weather, park closures and walker feedback at http://wild.tl/hbblabl

0 | Hobart Beach campground

This is a well-established campsite close to the beach and lake. There are garbage and recycling bins. Each camping space is well-defined and there is a large covered common area. The camp surrounds the stone and timber toilet and laundry facility.

0 | Hobart Beach large shelter

(410 m 7 mins) From the intersection, this walk follows the path and the sign to the 'Field Study Huts' past the large picnic shelter (on the left). The track soon passes a volleyball court (on the right) and a fire pit (on the left), then follows a track marker through the dense melaleuca. The track soon comes to a three-way intersection marked with several signs, including one pointing back to 'Hobart Beach Camping Area'. From the intersection, the walk continues straight along the track, following the 'Bondi Lake' sign through the melaleuca. The track soon comes to another three-way intersection, marked with another sign pointing back to 'Hobart Beach Camping Area'. Continue straight: From this intersection, this walk heads south along the track, following the 'Bondi Lake' sign through the melaleuca. The track soon comes to then crosses the dirt Bournda Rd to the 'Hobart Beach Camping Area 0.5km'sign on the otherside.

0.41 | Int. Bournda Rd and Hobart Beach Rd

(1.7 km 28 mins) Continue straight: From the road, this walk follows the sign to 'Bondi Lake' between the timber posts and along the wide track. The track winds through the tall heath for a while untill passing an old hut (on the left) where the track comes to a three way intersection marked with a 'hobart beach camp' sign pointing back along the track. From the intersection, this walk follows the 'bournda lagoon' sign along with wide track. The track passes along the side of Bondi Lake (not visable on the left) to come to a faint intersection with the signposted 'Field Studies Huts' track (on the right). Continue straight: From the intersection, this walk leaves the hill and the 'Field Studies Huts' sign behind, on the right of the track, as the track continues through the heath,heading up a slight rise to a signposted intersection in Bournda Beach car park.

2.11 | Optional sidetrip to Bondi Lake Sth

(390 m 6 mins) Turn left: From the car park, this walk heads between the trees at the point where three short vertical logs mark the track. The track heads down through the bush to the base of a set of stairs.

Turn left: From the bottom of the stairs, the walk keeps the bottom of the dunes to the right for some time and then tends to the left through the trees. The track winds through the trees to open out onto the large treeless clearing of Bondi Lake. At the end of this side trip, retrace your steps back to the main walk then Veer left.

2.11 | Bondi Lake

Bondi Lake lies south of Tathra, behind Bournda Beach in Bournda National Park. The lake, when filled, is a shallow body of fresh water, which is fed by streams all found within the National Park. The lake, when dry, resembles a paddock with many kangaroos grazing in the middle of the dry lake. The lake can be accessed by bush tracks from Bournda Lagoon car park or Hobart Beach camping area.

2.11 | Bournda Beach car park

(90 m 1 mins) Continue straight: From the intersection, the walk follows the 'Bournda Lagoon' sign up the hill to the signposted intersection with a management trail.

2.19 | Bournda Lagoon Carpark

(150 m 3 mins) Turn left: From the gate, this walk heads up through the car park following the 'Hobart Beach Camping Area' arrow on the signpost. The trail comes to a signpost for 'Bournda Beach Parking Area'.

2.34 | Bournda Beach picnic area

Bournda Beach picnic area is found next to Bournda Lagoon car park, in Bournda National Park. The picnic area is shaded by the trees behind Bournda Beach, which is between Tathra and Merimbula. The picnic area has modest facilities with a few picnic tables, BBQ pit and a toilet nearby. The picnic area is a great place to eat lunch before heading down to Bournda Beach or Lagoon, which are only a stroll away through the bush.

2.34 | Bournda Lagoon Carpark

(240 m 5 mins) Turn right: From the intersection, this walk heads along the car park (on the right) to the signposted intersection at the other corner of the car park. The walk then follows the sign 'Bournda Walking Track' down the hill. The track winds for a short time to come to a 'Walking Track' signposted intersection before the lagoon.

Veer right: From the intersection, this walk follows the arrow on the sign 'Walking Track' keeping the lagoon on the left. The track soon meets a signposted hill, which it heads up, coming to an signposted intersection on the left.

Continue straight: From the intersection, this walk follows the sign to the lookout. The track winds through the trees, up onto a rocky platform overlooking the lagoon and beach.

2.58 | Bournda Lagoon Lookout

Bournda Lagoon lookout is a small unfenced rock platform perched above Bournda Lagoon, in Bournda National Park. The views to the south, over the lake, reveal how close the lagoon is to the beach. The angle of the lookout onto the water gives a look through the water to the bottom of the lagoon.

2.58 | Bournda Lagoon Lookout

(2.3 km 45 mins) Turn around: From the lookout, this walk heads away from the unfenced rock edge and into the trees. The track keeps the lagoon below on the right as it winds through the trees to a signposted intersection.

Turn left: From the intersection, this walk follows the sign 'Walking Track', winding up the hill, then turning left and soon coming to a 'Walking Track' signposted intersection.

Continue straight: From the intersection, this walk follows the 'Walking Track' arrow down the steps. The steps lead the walk beneath a line of cliffs, then the track turns left, down the hill, entering an area of rainforest vegetation (which is signposted). The track then continues down closer to the water where it turns right, and keeps the lagoon on the left for some time. The track then passes a whole lot of seats with a signpost marked 'Study Area 1'. The track continues past this to more closely follow the waterline, on the left, coming to 'Study Area 2'. The walk passes over a log then follows the

track markers along the creek bank. The track then turns left, up the hill, and follows a rocky path over the hill and down to a dry creek crossing. The track crosses to the other side, where there is a signpost.

Veer right: From the intersection, this walk follows the arrow up the rocky hill. The track winds along the hillside, with Sandy Beach Creek below on the right. The track soon descends from the hill, meandering through the bush, tending left (away from the creek) to a well-signposted intersection.

4.91 | Alternate Route Int North Tura Carpark and Bournda

(960 m 17 mins) Turn left: From the intersection, the walk follows the 'Bournda Lagoon via Bournda Headland' sign, tending left down the hill. The walk heads straight past a 'Kunzea' sign to the right, before passing over numerous speed bump like mounds on a white dirt path. The track continues straight up this hill to wind past a 'Melaleuca' sign to the left of the track. From here, the track meanders down the hill to a signposted intersection.

Veer left: From the intersection, this walk follows the sign to 'Bournda Lagoon via Bournda Headland', keeping the ocean on the right of the track. The track winds behind the dunes to soon come to a signposted intersection. Now Continue straight to rejoin the main walk.

4.91 | Int. North Tura Carpark and Bournda Lagoon Trk

(760 m 13 mins) Turn right: From the intersection, this walk follows the sign 'Nth Tura Carpark' down the hill. The sandy track meanders through the heath to a signposted intersection.

Turn left: From the intersection, this walk follows the sign to 'Nth Tura Carpark', heading down the track through the thick heath. The track winds a little as it passes into areas of open and closed heath, and also passes a 'Walking Track' sign. The walk continues for a short time to meet a signposted intersection with picnic tables at the car park.

5.68 | Optional sidetrip to Nth Tura Lookout

 $(50\,m)$ Turn right: From the intersection, the walk heads away from the sign and the picnic tables, which are on the right, keeping the car park on your right. The walk comes to the middle of the car park where a fenced-track leads out onto a verandah.

Turn left: From the intersection, the walk follows the sign for 'Viewing Platform' out to the verandah lookout. At the end of this side trip, retrace your steps back to the main walk then Veer right.

5.68 | North Tura Lookout

North Tura Beach Lookout is located between Tathra and Merimbula in Bournda National Park. The lookout has stunning views over North Tura Beach, all the way south to Tura Headland and out to sea. The lookout is also a great viewing point for Turingal Head and Bournda Island. The lookout is easily accessed from North Tura car park and is wheelchair-accessible.

5.68 | Nth Tura Car Park Picnic Area

(100 m 2 mins) Turn left: From the intersection, this walk follows the sign 'Steps to Beach 80m' down the hill. The walk winds down through the melaleuca trees to an unsignposted intersection with a set of stairs.

Turn right: From the intersection, this walk follows the stairs down the hill and through the heath and then onto the beach.

5.77 | Nth Tura Beach

(780 m 13 mins) Turn left: From the staircase, this walk heads north along the beach towards Bournda Island, keeping the ocean to the right. Just before the rocky Bournda Island, there is a small but distinct track on the left through the heath.

6.56 | Optional sidetrip to Bournda Island

(220 m 4 mins) Turn right: From the bottom of the steps, this walk heads

away from the stairs and across the beach towards Bournda Island. The walk continues along the sand to a small cave feature at the base of the island.

Veer right: From the intersection, the walk keeps the cave feature on the right and climbs up the ridge of rock. The track winds along the left-hand side of the island, with the ocean below on the left. The walk heads up onto the hill with views of both North Tura and Bournda Beaches. At the end of this side trip, retrace your steps back to the main walk then Veer right.

6.56 | Bournda Island

Bournda Island separates Bournda and North Tura beaches, and is located between Tathra and Merimbula. The island is joined to the mainland by a tombola beach, which can be submerged by the tide to form a real island. Bournda Island is covered in low dune shrub vegetation species that are perched on top of the rocky island. Access to the island is at low tide from Bournda or North Tura beaches. Bournda Island can also be accessed from the Bournda Lagoon via Headland Track.

6.56 | Nth Tura Beach and Bournda Island Trk

(230 m 4 mins) Turn left: From the beach, the walk heads up the stairs away from the ocean. The walk heads over the top of the hill to a signposted intersection.

Turn right: From the intersection, this walk follows the sign to 'Bournda Lagoon', following the white fencing. The walk keeps the ocean on the right as it winds down to a grassy lookout on the right of the track (with fantastic views of Bournda Island). The walk then heads down some stairs to a signposted intersection on the beach.

6.79 | Bournda Beach

(580 m 9 mins) Continue straight: From the intersection at the southern end of the beach, the walk heads along the beach, keeping the ocean to the right, and the dunes to the left. The walk continues past views of Bournda Lagoon to a spot opposite a set of stairs (going up the taller dunes on the left).

7.36 | Bournda Beach

Bournda Beach, Bournda National Park, lies between Tathra and Merimbula, and forms the southern end of Wallagoot Beach. The beach provides some good surf conditions with a south-easterly aspect (not patrolled). At the southern end of the beach is Bournda Island, attached to the beach by a rocky headland and tombola (sand joining the island to mainland). The dunes backing the beach are undergoing rehabilitation. Bournda Beach is accessed by Bournda Rd at either Hobart Beach camping area, Bournda Lagoon or Wallagoot Gap parking areas.

7.36 | Bournda Beach

(2.2 km 34 mins) Continue straight: From the middle of the beach, opposite a set of erosion control steps, the walk heads along the beach, keeping the ocean to the right. The walk continues along the beach until it comes opposite a set of erosion control steps to the left.

Continue straight: From the middle of the beach, across from a set of erosion control steps, the walk heads along the beach, keeping the ocean to the right. The walk continues along the beach for quite some time to a point opposite a set of erosion control steps going up the dunes to the left.

9.53 | Wallagoot Beach

Wallagoot Beach, is located east of Wallagoot Lake in Bournda National Park, between Tathra and Merimbula. The beach is a large expanse of white sand, with surf conditions created by its south easterly aspect. The beach's northern end sometimes floods, due to Wallagoot Lake breaking through the beach's sand barrier. Alternative access (instead of Wallagoot Lake Rd) is from Bournda Rd, through Hobart Beach camping area.

9.53 | Wallagoot Beach

(300 m 5 mins) Turn left: From the intersection, this walk heads away from the beach and up the erosion control stairs. The walk then heads down the stairs onto a sandy clear trail which winds through the bush. The track soon meets a signposted intersection.

9.83 | Ocean beaches carpark Trk

(430 m 6 mins) Turn left: From the intersection, this walk follows the sign to the 'Parking Area' along the sandy track, towards the distant hills. The walk winds though the melaleuca, some of which are on the track. The soon comes to a timber boardwalk and a three way intersection with a 'Ocean Beaches' sign pointing back along the track. From the intersection, this walk follows the 'Hobart Beach camp' sign off the end of the board walk to the come to a car park a short distance later. A the carpark the walk turns right to find a signposted intersection next to the picnic table.

Turn right: From the intersection, this walk follows the arrow on the sign to 'Wallagoot Lake', away from the car park and picnic table. The track tends right, down the hill, for approximately 50m to an intersection on the shore of Wallagoot Lake.

10.26 | Hobart Beach


Hobart Beach is located on the southern shores of Wallagoot Lake, between Tathra and Merimbula. Hobart Beach extends from the sand dunes to Scotts Bay, on Wallagoot Lake. The beach is a thin slice of white sand between the treeline and the lake, and provides plenty of opportunity to go for a swim and enjoy the water. Access to the beach is through Hobart Beach camping area, off Bournda Rd in Bournda National Park.

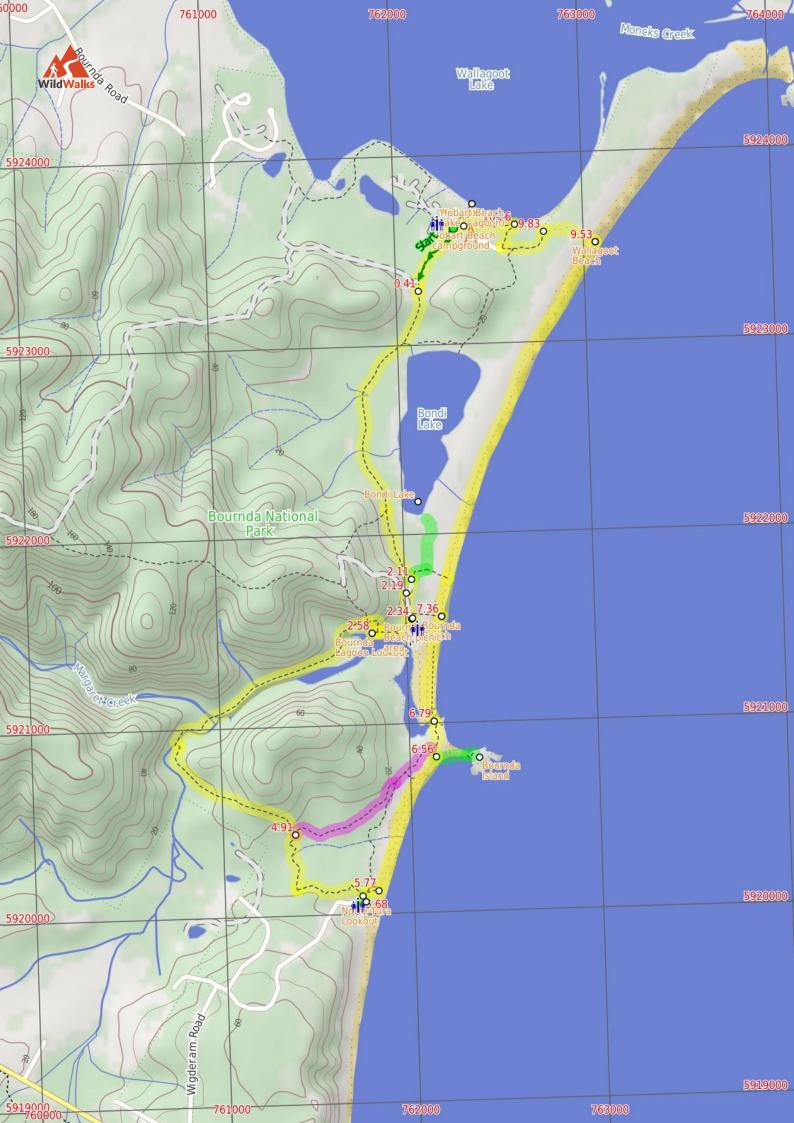
10.26 | Wallagoot Lake (Lagoon)

Wallagoot Lake, Bournda National Park, is located between Tathra and Merimbula on the Sapphire Coast Drive. Wallagoot Lake is a large expanse of water, although it is only two to three metres deep. The lake's catchment is found predominantly within Bournda National Park, the main tributary being Moncks Creek. The lake is blocked from the ocean by sand dunes on the eastern end - these dunes are broken intermittently, connecting the lake with the sea. Wallagoot Lake is home to many bird species including Black Swans and a threatened Tern. The lake is a popular spot for picnics and other recreation. Hobart Beach camping area lies on the southern shore of the lake, and on the northern edge lies the Wallagoot Lake Boat Club, with its parking, and also a picnic area, providing plenty of opportunities to enjoy the lake. Wallagoot Lake can be accessed by Wallagoot Lake Rd off the Sapphire Coast Drive. More info.

10.26 | Wallagoot Lake Shore (Hobart Beach)

(330 m 5 mins) Turn sharp left: From the intersection, the walk heads away from Wallagoot Lake, keeping it a bit to the right for a short time, passing a post with a red reflective marker. The track tends right, away from the lake and the beach, to come into view of a clearing, the campsite, on the left. The track continues to an area with cut logs on the ground. The walk passes these logs, continuing to the main road, to the right of large triangular shelter where there is a signpost.





Summary navigation sheet for the Hobart Beach, Bournda Lagoon and Beach loop

Hobart Beach large shelter		Summary navigation sheet for the Hobart Beach, Bournua Lagoon and Beach loop						
3-6,797,149,94 (ĞR Wolumla, 621233) 1-13	km	From	Up/Dwn	Length	Initial directions (Use full tracknotes and maps for more detail) WildWalks			
3-36,8149,9379 (GR Wolumla, 620218) 3-36,8137,149,9375 (GR Wolumla, 620217) 3-36,8144,149,9372 (GR Wolumla, 620217) 3-36,8144,149,9372 (GR Wolumla, 620217) 3-36,8144,149,9372 (GR Wolumla, 620217) 3-36,8144,149,9372 (GR Wolumla, 620217) 3-36,8163,149,9373 (GR Wolumla, 620216) 3-8 Bournda Lagoon Carpark 3-36,8163,149,9352 (GR Wolumla, 620216) 3-8 Bournda Lagoon Lookout 3-8 Bournda Lagoon Lookout 3-8 Bournda Lagoon Lookout 3-8 Bournda Lagoon Carpark 3-8 Bournda Lagoon Lookout 4-8 Bournda Lagoon Carpark 3-8 Bournda Lagoon Lookout 4-8 Bournda Lagoon Tik 3-9 Bournda Lagoon Tik 3-8	0.00				From the intersection, this walk follows the path and the sign to the 'Field Study Huts' past the large picnic shelter (on the left).			
-36.8137,149,9375 (GR Wolumla, 620218) 2.11 Bournda Beach car park 3 90 m 3 80 m 3	0.41				Continue straight: From the road, this walk follows the sign to 'Bondi Lake' between the timber posts and along the wide track.			
-36.8137,149.9375 (GR Wolumla, 620218) 9 Bournda Lagoon Carpark -36.8144,149.9372 (GR Wolumla, 620217) -36.8144,149.9372 (GR Wolumla, 620216) -36.8156,149.9375 (GR Wolumla, 618215) -36.8259,149.936 (GR Wolumla, 618215) -36.8259,149.936 (GR Wolumla, 614204) -36.8259,149.936 (GR Wolumla, 617201) -36.8286,149.9346 (GR Wolumla, 617201) -36.8286,149.9356 (GR Wolumla, 618201) -36.8286,149.9356 (GR Wolumla, 621208) -36.8155,149.9386 (GR Wolumla, 621208) -36.8155,149.9386 (GR Wolumla, 621208) -36.8155,149.9393 (GR Wolumla, 621208) -36.8155,149.9393 (GR Wolumla, 621208) -36.8155,149.9393 (GR Wolumla, 621208) -36.8156,149.9356 (GR Wolumla, 621208) -36.8156,149.9366 (GR Wolumla, 621208) -37.80 m -38.80 correct of the car park in the ritersection, this walk heads up the stairs away from the ocean. -36.8286,149.9366 (GR Wolumla, 621208) -36.8186,149.9366 (GR Wolumla, 621208) -37.80 m -38.80 correct of the car park in the car park in the care park in	2.11				Optional sidetrip to Bondi Lake Sth. Turn left: From the car park, this walk heads between the trees at the point where three short vertical logs mark the track.			
-36.8144,149.9372 (ĠR Wolumla, 620217) 2.3 Bournda Lagoon Carpark -36.8156,149.9375 (ĠR Wolumla, 620216) 2.5 Bournda Lagoon Lookout -36.8163,149.9352 (GR Wolumla, 618215) -62 Simins 2.5 Bournda Lagoon Lookout -36.8163,149.9352 (GR Wolumla, 618215) -62 Simins 2.5 Bournda Lagoon Lookout -36.8163,149.9352 (GR Wolumla, 618215) -62 Simins 2.5 Bournda Lagoon Lookout -36.8259,149.9306 (GR Wolumla, 618215) -36.8259,149.9306 (GR Wolumla, 614204) -18 17 mins -36.8259,149.9306 (GR Wolumla, 614204) -18 17 mins -36.8259,149.9306 (GR Wolumla, 614204) -18 17 mins -36.8259,149.9306 (GR Wolumla, 614204) -19 10 th North Tura Carpark and Bournda Lagoon Trk -36.8259,149.9306 (GR Wolumla, 614204) -10 10 th North Tura Carpark de Bournda Lagoon Trk -36.8259,149.9306 (GR Wolumla, 614204) -10 10 th Tura Carpark Picnic Area -36.8288,149.9346 (GR Wolumla, 617201) -36.8288,149.9346 (GR Wolumla, 617201) -36.8288,149.9346 (GR Wolumla, 617201) -36.8288,149.9346 (GR Wolumla, 617201) -36.8288,149.9346 (GR Wolumla, 618201) -36.8288,149.9346 (GR	2.11				Continue straight: From the intersection, the walk follows the 'Bournda Lagoon' sign up the hill to the signposted intersection with a management trail.			
-36.8156,149.9375 (ĞR Wolumla, 620216) -8 5 mins at the other corner of the car park. 2.58 Bournda Lagoon Lookout -36.8163,149.9352 (GR Wolumla, 618215) -62 45 mins 4.91 Int North Tura Carpark and Bournda Lagoon Trk -36.8259,149.9306 (GR Wolumla, 614204) 4.91 Int. North Tura Carpark and Bournda Lagoon Trk -36.8259,149.9306 (GR Wolumla, 614204) 4.91 Int. North Tura Carpark and Bournda Lagoon Trk -36.8259,149.9306 (GR Wolumla, 614204) 4.92 Int. North Tura Carpark and Bournda Lagoon Trk -36.8259,149.9306 (GR Wolumla, 614204) 4.93 Int. North Tura Carpark and Bournda Lagoon Trk -36.8259,149.9306 (GR Wolumla, 614204) 4.94 Int. North Tura Carpark and Bournda Lagoon Trk -36.8259,149.9306 (GR Wolumla, 614204) 4.95 Int. North Tura Carpark and Bournda Lagoon Trk. Turn left: From the intersection, this walk follows the sign 'Nth Tura Carpark' down the hill. 5.68 Nth Tura Car Park Picnic Area -36.8288,149.9346 (GR Wolumla, 617201) 5.79 Nth Tura Beach -36.8258,149.9356 (GR Wolumla, 618201) 6.50 Nth Tura Beach and Bournda Island Trk -36.8222,149.939 (GR Wolumla, 618201) 6.50 Nth Tura Beach and Bournda Island Trk -36.8222,149.939 (GR Wolumla, 621208) 6.50 Nth Tura Beach and Bournda Island Trk -36.8222,149.939 (GR Wolumla, 621208) 6.50 Nth Tura Beach and Bournda Island Trk -36.8222,149.939 (GR Wolumla, 621208) 6.50 Nth Tura Beach and Bournda Island Trk -36.8222,149.939 (GR Wolumla, 621208) 6.50 Nth Tura Beach and Bournda Island Trk -36.8222,149.939 (GR Wolumla, 621208) 6.50 Nth Tura Beach and Bournda Island Trk -36.8221,149.939 (GR Wolumla, 621208) 6.50 Nth Tura Beach and Bournda Island Trk -36.8221,149.939 (GR Wolumla, 621208) 6.50 Nth Tura Beach and Bournda Island Trk -36.8221,149.939 (GR Wolumla, 621208) 6.50 Nth Tura Beach and Bournda Island Trk -36.8221,149.939 (GR Wolumla, 621208) 6.50 Nth Tura Beach and Bournda Island Trk -36.8221,149.939 (GR Wolumla, 621208) 6.50 Nth Tura Beach and Bournda Island Trk -36.8221,149.939 (GR Wolumla, 621208) 6.50 Nth Tura Beach and Bournda Island Trk -36.8225,149.93	2.19				Turn left: From the gate, this walk heads up through the car park following the 'Hobart Beach Camping Area' arrow on the signpost.			
-36.8163,149.9352 (GR Wolumla, 618215) 4.91 Int North Tura Carpark and Bournda Lagoon Trk -36.8259,149.9306 (GR Wolumla, 614204) 4.91 Int. North Tura Carpark and Bournda Lagoon Trk -36.8259,149.9306 (GR Wolumla, 614204) 4.91 Int. North Tura Carpark and Bournda Lagoon Trk -36.8259,149.9306 (GR Wolumla, 614204) 4.91 Int. North Tura Carpark and Bournda Lagoon Trk -36.8259,149.9306 (GR Wolumla, 614204) 4.92 Int. North Tura Carpark and Bournda Lagoon Trk -36.8259,149.9306 (GR Wolumla, 614204) 4.93 Int. North Tura Carpark and Bournda Lagoon Trk -36.8259,149.9306 (GR Wolumla, 614204) 4.94 Int. North Tura Carpark and Bournda Lagoon Trk -36.8259,149.9306 (GR Wolumla, 614204) 4.95 Int. North Tura Carpark and Bournda Lagoon Trk -36.8259,149.9306 (GR Wolumla, 614204) 4.95 Int. North Tura Carpark and Bournda Lagoon Trk -36.8259,149.9306 (GR Wolumla, 614204) 4.95 Int. North Tura Carpark and Bournda Lagoon Trk -36.8259,149.9346 (GR Wolumla, 614204) 4.96 Int. North Tura Carpark and Bournda Lagoon Trk -36.8259,149.9346 (GR Wolumla, 614204) 4.97 Int. North Tura Carpark and Bournda Lagoon Trk -36.8259,149.9346 (GR Wolumla, 614204) 4.98 Int. North Tura Carpark and Bournda Lagoon Trk -36 Robert Tura Park Picnic Area -36.8259,149.9346 (GR Wolumla, 614204) 4.99 Int. North Tura Carpark and Bournda Lagoon Trk -36 Robert Tura Park Picnic Area -36.8259,149.9346 (GR Wolumla, 614204) 4.90 Int. North Tura Carpark and Bournda Lagoon Trk -36 Robert Tura Park Picnic Area -36.8259,149.9346 (GR Wolumla, 61201) 4.0 Int. North Tura Carpark and Bournda Lagoon Trk -36 Robert Tura Park Picnic Area -36.8259,149.9346 (GR Wolumla, 61201) 4.0 Int. North Tura Carpark and Bournda Lagoon Trk -36 Robert Tura Park Picnic Area -36.8259,149.936 (GR Wolumla, 61208) 4.0 Int. North Tura Carpark and Bournda Lagoon Trk -36 Robert Tura Park Park Picnic Area -36.8259,149.936 (GR Wolumla, 61208) 4.0 Int. North Tura Carpark Int Bournda Lagoon Trk -36 Robert Tura Park Picnic Area -36.8259,149.936 (GR Wolumla, 61201) 5.7 Nth Tura Beach and Bournda Lago	2.34	Bournda Lagoon Carpark -36.8156,149.9375 (GR Wolumla, 620216)			Turn right: From the intersection, this walk heads along the car park (on the right) to the signposted intersection at the other corner of the car park.			
-36.8259,149.9306 (GR Wolumla, 614204) 4.91 Int. North Tura Carpark and Bournda Lagoon Trk -36.8259,149.9306 (GR Wolumla, 614204) 5.68 Nth Tura Car Park Picnic Area -36.8288,149.9346 (GR Wolumla, 617201) 5.68 Nth Tura Car Park Picnic Area -36.8288,149.9346 (GR Wolumla, 617201) 5.77 Nth Tura Beach -36.8286,149.9356 (GR Wolumla, 618201) 5.78 Nth Tura Beach and Bournda Island Trk -36.8222,149.939 (GR Wolumla, 621208) 6.56 Nth Tura Beach and Bournda Island Trk -36.8222,149.939 (GR Wolumla, 621208) 6.79 Bournda Beach -36.8205,149.938 (GR Wolumla, 621200) 6.79 Bournda Beach -36.8205,149.938 (GR Wolumla, 621210) 6.70 Wolumla, 621206 6.70 Bournda Beach -36.8205,149.939 (GR Wolumla, 621210) 6.70 Wolumla, 621208 6.70 Bournda Beach -36.8205,149.939 (GR Wolumla, 621210) 6.70 Wolumla, 621208 6.70 Bournda Beach -36.8205,149.939 (GR Wolumla, 621210) 6.70 Wolumla, 621208 6.70 Bournda Beach -36.8205,149.939 (GR Wolumla, 621210) 6.70 Wolumla, 621208 6.70 Bournda Beach -36.8205,149.939 (GR Wolumla, 621210) 6.70 Wolumla, 621208 6.70 Bournda Beach -36.8205,149.939 (GR Wolumla, 621210) 6.70 Wolumla, 621208 6.70 Wolumla, 621208 6.70 Bournda Beach -36.8205,149.939 (GR Wolumla, 621210) 6.70 Wolumla, 621208 6.70 Bournda Beach -36.8205,149.939 (GR Wolumla, 621210) 6.70 Wolumla, 621208 6.70 Wolumla,	2.58	Bournda Lagoon Lookout -36.8163,149.9352 (GR Wolumla, 618215)			Turn around: From the lookout, this walk heads away from the unfenced rock edge and into the trees.			
-36.8259,149.9306 (GR Wolumla, 614204) 5.68 Nth Tura Car Park Picnic Area -36.8288,149.9346 (GR Wolumla, 617201) 5.68 Nth Tura Car Park Picnic Area -36.8288,149.9346 (GR Wolumla, 617201) 5.70 Nth Tura Beach -36.8286,149.9356 (GR Wolumla, 618201) 6.50 Nth Tura Beach and Bournda Island Trk -36.8222,149.939 (GR Wolumla, 621208) 6.50 Nth Tura Beach and Bournda Island Trk -36.8222,149.939 (GR Wolumla, 621208) 6.50 Nth Tura Beach and Bournda Island Trk -36.8222,149.939 (GR Wolumla, 621208) 6.50 Nth Tura Beach and Bournda Island Trk -36.8222,149.939 (GR Wolumla, 621208) 6.50 Nth Tura Beach and Bournda Island Trk -36.8222,149.939 (GR Wolumla, 621208) 6.50 Nth Tura Beach and Bournda Island Trk -36.8222,149.939 (GR Wolumla, 621208) 6.50 Nth Tura Beach and Bournda Island Trk -36.8222,149.939 (GR Wolumla, 621208) 6.50 Nth Tura Beach and Bournda Island Trk -36.8225,149.939 (GR Wolumla, 621208) 6.50 Nth Tura Beach and Bournda Island Trk -36.825,149.939 (GR Wolumla, 621208) 6.70 Bournda Beach -36.825,149.938 (GR Wolumla, 621208) 6.71 Bournda Beach -36.8205,149.938 (GR Wolumla, 621208) 6.72 Bournda Beach -36.8205,149.938 (GR Wolumla, 621210) 6.73 Bournda Beach -36.8205,149.938 (GR Wolumla, 621210) 6.74 Wolumla, 621208 6.75 Wallagoot Beach -36.8155,149.9393 (GR Wolumla, 631235) 75 S mins 70 Turn left: From the intersection, this walk heads away from the beach and up the erosion control stai the beach, keeping the ocean to the right. 71 Turn left: From the intersection, this walk heads away from the beach and up the erosion control stai the beach, keeping the ocean to the right. 72 S mins 73 S Ocean beaches carpark Trk 74 S 0 m Turn left: From the intersection, this walk heads away from the beach and up the erosion control stai turn right: From the intersection, this walk heads away from the beach and up the erosion control stai turn right: From the intersection, this walk heads away from the beach and up the erosion control stai turn right: From the intersection, this walk heads away from the beach and u	4.91				Alternate Route Int North Tura Carpark and Bournda Lagoon Trk. Turn left: From the intersection, the walk follows the 'Bournda Lagoon via Bournda Headland' sign, tending left down the hill.			
-36.8288,149.9346 (GR Wolumla, 617201) 5.68 Nth Tura Car Park Picnic Area -36.8288,149.9346 (GR Wolumla, 617201) 5.77 Nth Tura Beach -36.8286,149.9356 (GR Wolumla, 618201) 6.56 Nth Tura Beach and Bournda Island Trk -36.8222,149.939 (GR Wolumla, 621208) 6.57 Nth Tura Beach and Bournda Island Trk -36.8222,149.939 (GR Wolumla, 621208) 6.58 Nth Tura Beach and Bournda Island Trk -36.8222,149.939 (GR Wolumla, 621208) 6.59 Nth Tura Beach and Bournda Island Trk -36.8222,149.939 (GR Wolumla, 621208) 6.50 Nth Tura Beach and Bournda Island Trk -36.8222,149.939 (GR Wolumla, 621208) 6.50 Nth Tura Beach and Bournda Island Trk -36.8222,149.939 (GR Wolumla, 621208) 6.50 Nth Tura Beach and Bournda Island Trk -36.8222,149.939 (GR Wolumla, 621208) 6.70 Bournda Beach -36.8205,149.9388 (GR Wolumla, 621210) 6.71 Bournda Beach -36.8205,149.9393 (GR Wolumla, 621210) 6.72 Bournda Beach -36.8205,149.9393 (GR Wolumla, 621210) 6.73 Bournda Beach -36.8205,149.9393 (GR Wolumla, 621210) 6.74 Sunda Beach -36.8205,149.9393 (GR Wolumla, 621210) 6.75 Wallagoot Beach -36.8205,149.9484 (GR Wolumla, 631235) 6.77 Turn left: From the intersection, this walk heads away from the beach and up the erosion control stail the beach, keeping the ocean to the right. 7 Turn left: From the intersection, this walk heads away from the beach and up the erosion control stail the beach, keeping the ocean to the right. 8 Turn left: From the intersection, this walk heads away from the beach and up the erosion control stail the beach, keeping the ocean to the right. 8 Turn left: From the intersection, this walk heads away from the beach and up the erosion control stail the beach, keeping the ocean to the right. 8 Turn left: From the intersection, this walk follows the sign to the 'Parking Area' along the sandy tracle tracks.	4.91				Turn right: From the intersection, this walk follows the sign 'Nth Tura Carpark' down the hill.			
-36.8288,149.9346 (GR Wolumla, 617201) -4 2 mins 5.77 Nth Tura Beach -36.8286,149.9356 (GR Wolumla, 618201) -5 Nth Tura Beach and Bournda Island Trk -36.8222,149.939 (GR Wolumla, 621208) -5 4 mins -36.8222,149.939 (GR Wolumla, 621208) -7 Turn left: From the staircase, this walk heads north along the beach towards Bournda Island, Turn right: From the bottom of the steps, this walk heads away is stairs and across the beach towards Bournda Island. Turn left: From the beach, the walk heads up the stairs away from the ocean36.8222,149.939 (GR Wolumla, 621208) -8 4 mins -36.8205,149.9388 (GR Wolumla, 621210) -3 9 mins -36.8205,149.9388 (GR Wolumla, 621210) -3 9 mins -36.8155,149.9393 (GR Wolumla, 622216) -3 300 m -	5.68			50 m	Optional sidetrip to Nth Tura Lookout. Turn right: From the intersection, the walk heads away from the sign and the picnic tables, which are on the right, keeping the car park on your right.			
-36.8286,149.9356 (GR Wolumla, 618201) 6.56 Nth Tura Beach and Bournda Island Trk -36.8222,149.939 (GR Wolumla, 621208) 6.56 Nth Tura Beach and Bournda Island Trk -36.8222,149.939 (GR Wolumla, 621208) 6.56 Nth Tura Beach and Bournda Island Trk -36.8222,149.939 (GR Wolumla, 621208) 6.79 Bournda Beach -36.8205,149.9388 (GR Wolumla, 621210) 7.36 Bournda Beach -36.8155,149.9393 (GR Wolumla, 622216) 7.37 Wallagoot Beach -36.8155,149.9484 (GR Wolumla, 631235) 7.80 Ocean beaches carpark Trk 7.90 Turn left: From the intersection, this walk heads away from the beach and up the erosion control stail the beach and up the e	5.68				Turn left: From the intersection, this walk follows the sign 'Steps to Beach 80m' down the hill.			
-36.8222,149.939 (GR Wolumla, 621208) -5 4 mins stairs and across the beach towards Bournda Island. 6.56 Nth Tura Beach and Bournda Island Trk -36.8222,149.939 (GR Wolumla, 621208) -8 4 mins 6.79 Bournda Beach -36.8205,149.9388 (GR Wolumla, 621210) -3 9 mins keeping the ocean to the right, and the dunes to the left. 7.36 Bournda Beach -36.8155,149.9393 (GR Wolumla, 622216) -12 34 mins the beach, keeping the ocean to the right. 9.53 Wallagoot Beach -36.7976,149.9484 (GR Wolumla, 631235) -2 5 mins 9.83 Ocean beaches carpark Trk -5 4 mins stairs and across the beach towards Bournda Island. Turn left: From the beach, the walk heads up the stairs away from the ocean. Continue straight: From the intersection at the southern end of the beach, the walk heads along the beach keeping the ocean to the right, and the dunes to the left. Continue straight: From the middle of the beach, opposite a set of erosion control steps, the walk heads along the beach, keeping the ocean to the right. Turn left: From the intersection, this walk heads away from the beach and up the erosion control stair and across the beach, the walk heads up the stairs away from the beach, the walk heads along the beach, the walk heads along the beach, the walk heads along the beach, the walk heads away from the beach and up the erosion control stair and across the beach, the walk heads along the beach, the walk heads along the beach, the walk heads along the beach and up the erosion control stair and across the beach, the walk heads along the beach, the walk heads along the beach and up the erosion control stair and across the beach, the walk heads along the beach and up the erosion control stair and across the beach, the walk heads along the beach and up the erosion control stair and across the beach, the walk heads along the beach and up the erosion control stair and across the beach, the walk heads along the beach and the beach and up the erosion control stair and across the beach and up the erosion control stair and across the beach a	5.77				Turn left: From the staircase, this walk heads north along the beach towards Bournda Island, keeping the ocean to the right.			
-36.8222,149.939 (GR Wolumla, 621208) -8 4 mins 6.79 Bournda Beach -36.8205,149.9388 (GR Wolumla, 621210) -3 9 mins keeping the ocean to the right, and the dunes to the left. 7.36 Bournda Beach -36.8155,149.9393 (GR Wolumla, 622216) -12 34 mins the beach, keeping the ocean to the right. 9.53 Wallagoot Beach -36.7976,149.9484 (GR Wolumla, 631235) -2 5 mins 9.83 Ocean beaches carpark Trk -3 4 mins -3 580 m Continue straight: From the intersection at the southern end of the beach, the walk heads along the beach walk heads as the beach, opposite a set of erosion control steps, the walk heads the beach, keeping the ocean to the right. Turn left: From the intersection, this walk heads away from the beach and up the erosion control stail. Turn left: From the intersection, this walk follows the sign to the 'Parking Area' along the sandy track	6.56				Optional sidetrip to Bournda Island. Turn right: From the bottom of the steps, this walk heads away from the stairs and across the beach towards Bournda Island.			
-36.8205,149.9388 (GR Wolumla, 621210) -3 9 mins keeping the ocean to the right, and the dunes to the left. 7.36 Bournda Beach -36.8155,149.9393 (GR Wolumla, 622216) -12 34 mins the beach, keeping the ocean to the right. 7.38 Wallagoot Beach -36.7976,149.9484 (GR Wolumla, 631235) -3 9 mins keeping the ocean to the right, and the dunes to the left. 7.39 Continue straight: From the middle of the beach, opposite a set of erosion control steps, the walk heads the beach, keeping the ocean to the right. 7.39 Turn left: From the intersection, this walk heads away from the beach and up the erosion control stain to the sign to the 'Parking Area' along the sandy tracky the sign to the 'Parking Area' along the sandy tracky the sign to the 'Parking Area' along the sandy tracky the sign to the 'Parking Area' along the sandy tracky the sign to the 'Parking Area' along the sandy tracky the sign to the 'Parking Area' along the sandy tracky the sign to the 'Parking Area' along the sandy tracky the sign to the 'Parking Area' along the sandy tracky the sign to the 'Parking Area' along the sandy tracky the sign to the 'Parking Area' along the sandy tracky the sign to the 'Parking Area' along the sandy tracky the sign to the 'Parking Area' along the sandy tracky the sign to the 'Parking Area' along the sandy tracky the sign to the 'Parking Area' along the sandy tracky the sign to the 'Parking Area' along the sandy tracky the sign to the 'Parking Area' along the sandy tracky the sign to the 'Parking Area' along the sandy tracky the sign to the 'Parking Area' along the sandy tracky the sign to the 'Parking Area' along the sandy tracky the sign to the 'Parking Area' along the sandy tracky the sign to the 'Parking Area' along the sandy tracky the sign to the 'Parking Area' along the sandy tracky the sign to the 'Parking Area' along the sandy tracky the sign to the 'Parking Area' along the sandy tracky the sign to the 'Parking Area' along the sandy tracky the sign to the 'Parking Area' along the sandy tracky the sandy tracky the	6.56				Turn left: From the beach, the walk heads up the stairs away from the ocean.			
-36.8155,149.9393 (GR Wolumla, 622216) 9.53 Wallagoot Beach -36.7976,149.9484 (GR Wolumla, 631235) 9.83 Ocean beaches carpark Trk 1 430 m Turn left: From the intersection, this walk heads away from the beach and up the erosion control stains the beach, keeping the ocean to the right. Turn left: From the intersection, this walk heads away from the beach and up the erosion control stains the beach, keeping the ocean to the right. Turn left: From the intersection, this walk follows the sign to the 'Parking Area' along the sandy track	6.79				Continue straight: From the intersection at the southern end of the beach, the walk heads along the beach, keeping the ocean to the right, and the dunes to the left.			
9.53 Wallagoot Beach -36.7976,149.9484 (GR Wolumla, 631235) 9.83 Ocean beaches carpark Trk 7 300 m 5 mins 7 Irrn left: From the intersection, this walk heads away from the beach and up the erosion control stain to the 'Parking Area' along the sandy track. 7 Turn left: From the intersection, this walk follows the sign to the 'Parking Area' along the sandy track.	7.36				Continue straight: From the middle of the beach, opposite a set of erosion control steps, the walk heads along the beach, keeping the ocean to the right.			
9.83 Ocean beaches carpark Trk 1 430 m Turn left: From the intersection, this walk follows the sign to the 'Parking Area' along the sandy tracl	9.53	Wallagoot Beach	•		Turn left: From the intersection, this walk heads away from the beach and up the erosion control stairs.			
	9.83		1		Turn left: From the intersection, this walk follows the sign to the 'Parking Area' along the sandy track, towards the distant hills.			
	10.26	Wallagoot Lake Shore (Hobart Beach)	1 0		Turn sharp left: From the intersection, the walk heads away from Wallagoot Lake, keeping it a bit to the right for a short time, passing a post with a red reflective marker.			